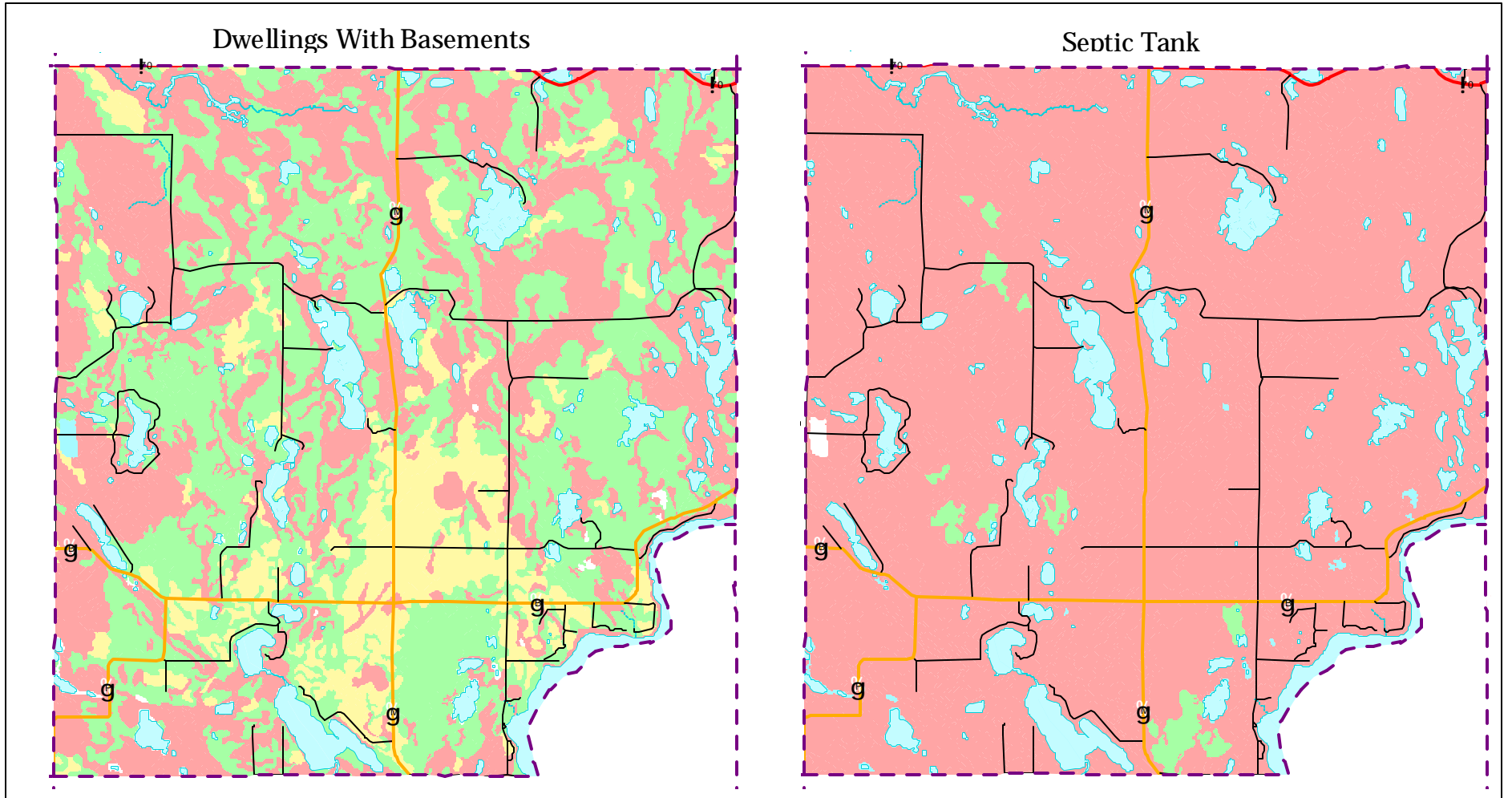










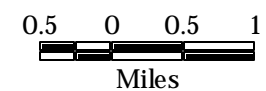


Soil Limitations - Town of Madge



-  Town Boundary
-  Federal Highway
-  State Highway
-  County Highway
-  Local Road
-  Water Features

-  Very limited
-  Somewhat limited
-  Not limited
-  Not Rated



Source: NRCS; Northwest Regional Planning Commission.